



REGIONAL SPECIALISED METEOROLOGICAL CENTRE-TROPICAL CYCLONES, NEW DELHI SPECIAL TROPICAL WEATHER OUTLOOK

DEMS-RSMC SPECIAL TROPICAL CYCLONES NEW DELHI DATED 15.12.2022

SPECIAL TROPICAL WEAHER OUTLOOK FOR NORTH INDIAN OCEAN (THE BAY OF BENGAL AND THE ARABIATN SEA) VALID FOR NEXT 120 HOURS ISSUED AT 0700 UTC OF 15.12.2022 BASED ON 0300 UTC OF 15.12.2022.

ARABIAN SEA:

(A) DEEP DEPRESSION OVER EASTCENTRAL AND ADJOINING SOUTHEAST ARABIAN SEA

DEPRESSION OVER EASTCENTRAL AND ADJOINING SOUTHEAST ARABIAN SEA MOVED WEST-NORTHWESTWARDS WITH A SPEED OF 09 KMPH DURING PAST 06 HOURS, **INTENSIFIED INTO A DEEP DEPRESSION** AND LAY CENTERED AT 0300UTC OF TODAY, THE 15TH DECEMBER 2022 NEAR LATITUDE 13.9°N AND LONGITUDE 67.8°E ABOUT 620 KM WEST-NORTHWEST OF AMINIDIVI (43311), ABOUT 670 KM WEST-SOUTHWEST OF PANJIM (43192) AND 1510 KM EAST-SOUTHEAST OF SALALAH (41316).

IT IS VERY LIKELY TO MOVE WESTWARDS OVER CENTRAL ARABIAN SEA AWAY FROM INDIAN COAST, MAINTAIN INTENSITY OF DEEP DEPRESSION BY 0000UTC OF TOMMORROW, 16^{TH} DECEMBER AND WEAKEN GRADUALLY THEREAFTER. IT WOULD MOVE NEARLY WESTWARD TILL 1200UTC 16^{TH} DECEMBER AND THEN RECURVE WEST-SOUTHWESTWARDS/SOUTHWESTWARDS.

FORECAST TRACK AND INTENSITY ARE GIVEN BELOW:

DATE/TIME(UTC)	FORECAST LEAD PERIOD	POSITION (LAT. ⁰ N/ LONG.	MAXIMUM SUSTAINED SURFACE	CATEGORY OF CYCLONIC
		`	WIND SPEED (KMPH)	DISTURBANCE
15.12.22/0300	00	13.9/67.8	55-65 GUSTING TO 75	DEEP DEPRESSION
15.12.22/1200	12	14.1/66.4	50-60 GUSTING TO 70	DEEP DEPRESSION
16.12.22/0000	24	14.2/64.8	45-55 GUSTING TO 65	DEPRESSION
16.12.22/1200	36	14.2/63.2	40-50 GUSTING TO 60	DEPRESSION
17.12.22/0000	48	14.1/61.6	35-45 GUSTING TO 55	DEPRESSION
17.12.22/1200	60	13.5/60.1	25-35 GUSTING TO 45	WELL MARKED LOW

AS PER INSAT 3D IMAGERY, INTENSITY OF THE SYSTEM IS T2.0. ASSOCIATED SCATTERED TO BROKEN LOW AND MEDIUM CLOUDS WITH EMBEDDED INTENSE TO VERY INTENSE CONVECTION LAY OVER EASTCENTRAL ARABIAN SEA ADJOINING SOUTHEAST ARABIAN SEA BETWEEN LATITUDE 10.0N & 17.0N AND LONG 65.0E & 72.0E. MINIMUM CLOUD TOP TEMPERATURE IS MINUS 93 DEG C (.)

ASSOCIATED MAXIMUM SUSTAINED WIND SPEED IS 30 KNOTS GUSTING TO 40 KNOTS. THE ESTIMATED CENTRAL PRESSURE IS 1000 HPA. SEA CONDITION IS LIKELY TO BE ROUGH TO VERY ROUGH OVER EASTCENTRAL & ADJOINING SOUTHEAST ARABIAN SEA.

BAY OF BENGAL:

(B) LOW PRESSURE AREA OVER SOUTHEAST BAY OF BENGAL AND ADJOINING AREAS OF EAST EQUATORIAL INDIAN OCEAN

THE **LOW PRESSURE AREA** OVER SOUTHEAST BAY OF BENGAL & ADJOINING AREAS OF EAST EQUATORIAL INDIAN OCEAN PERSISTS OVER THE SAME REGION AT 0300UTC OF TODAY, THE 15TH DECEMBER. IT IS LIKELY TO MOVE GRADUALLY WESTWARDS AND BECOME **WELL MARKED LOW PRESSURE AREA** OVER THE SAME REGION DUREING NEXT 12 HOURS. THEREAFTER, IT WOULD CONTINUE TO MOVE WESTWARDS AND MAINTAIN ITS INTENSITY OVER SOUTH BAY OF BENGAL TILL 0000UTC OF 17TH DECEMBER 2022.

SCATTERED TO BROKEN LOW AND MEDIUM CLOUDS WITH EMBEDDED INTENSE TO VERY INTENSE CONVECTION LAY OVER SOUTHEAST BAY OF BENGAL AND ADJOINING EQUTORIAL INDIAN OCEAN BETWEEN LATITUDE 2.0N & 10N AND LONG 85.0E & 93.0E. MINIMUM CLOUD TOP TEMPERATURE IS MINUS 93 DEG C.

ASSOCIATED MAXIMUM SUSTAINED WIND SPEED IS 10-15 KNOTS AND NORTH OF THE SYSTEM IS 25 KNOTS. THE ESTIMATED CENTRAL PRESSURE IS 1007 HPA. SEA CONDITION IS LIKELY TO BE ROUGH OVER SOUTHEAST BAY OF BENGAL AND ADJOINING AREAS OF EQUATORIAL INDIAN OCEAN.

PROBABILITY OF CYCLOGENESIS (FORMATION OF DEPRESSION) DURING NEXT 120 HRS:

24 HOURS	24-48 HOURS	48-72 HOURS	72-96 HOURS	96-120 HOURS
NIL	NIL	NIL	NIL	NIL

REMARKS:

ARABIAN SEA:

SEA SURFACE TEMPERATURE IS ABOUT 28-29°C OVER EASTCENTRAL AND ADJOINING SOUTHEAST ARABIAN SEA BECOMING 27°C TO THE WEST OF 67°E. LOW LEVEL RELATIVE VORTICITY IS AROUND 100X10⁻⁵ S⁻¹ AT THE SOUTHWEST OF THE SYSTEM CENTRE. LOW LEVEL CONVERGENCE IS ABOUT 5X10⁻⁵ S⁻¹ TO THE NORTHEAST SECTOR OF SYSTEM CENTRE. UPPER LEVEL DIVERGENCE IS ABOUT 10-20X10⁻⁵ S⁻¹ TO THE NORTHEAST OF THE SYSTEM CENTRE. MODERATE VERTICAL WIND SHEAR OF ABOUT 10-15 KNOTS IS PREVAILING AROUND THE SYSTEM AND HIGH ALONG THE FORECAST TRACK. MULTI-SATELLITE WINDS ARE INDICATING STRONGER WINDS IN THE NORTHEAST SECTOR.

TOTAL PRECIPITABLE WATER VAPOUR IMAGERY INDICATES COLD AND DRY AIR ADVECTION FROM NORTHWEST SECTOR TO THE SYSTEM AND THE SYSTEM IS MOVING TOWARDS STRONGER VERTICAL WIND SHEAR OF 25-40 KTS. THESE ENVIRONMENTAL FEATURES INDICATE, THE SYSTEM IS LIKELY TO REMAIN AT INTENSITY OF DEEP DEPRESSION TILL 1200UTC OF TODAY 15TH DEC AND THEN LIKELY TO WEAKEN INTO THEREAFTER. THE SYSTEM IS **CURRENTLY** MOVING DEPRESSION WEST-NORTHWESTWARDS UNDER THE INFLUENCE OF EAST-SOUTHEASTERLY PREVAILING IN THE PERIPHERY OF THE RIDGE NEAR 16°N IN THE MIDDLE AND UPPER TROPOSPHERIC LEVELS.

AS THE SYSTEM WEAKENS THE VERTICAL EXTENSION IS EXPECTED TO DECREASE FROM TOMORROW, 16TH DECEMBER. AS A RESULT THE STEARING LEVEL WILL CHANGE TO LOWER TO MIDDLE TROPOSPHERIC LEVELS. IN THE LOWER AND MIDDLE TROPOSPHERIC LEVELS, NORTHEASTERLY/EAST-NORTHEASTERLY WINDS ARE LIKELY TO PREVAIL LEADING TO GRADUAL SOUTHWESTEWARDS MOVEMENT OF THE SYSTEM FROM 17TH DECEMBER ONWARDS.

VARIOUS MODELS INDICATE THAT THE SYSTEM IS LIKELY TO MOVE WESTWARDS TILL 0000UTC OF 17TH DECEMBER AND SOUTHWESTWARDS THEREAFTER.

IN VIEW OF ABOVE, IT IS VERY LIKELY TO MOVE WESTWARDS OVER CENTRAL ARABIAN SEA AWAY FROM INDIAN COAST, MAINTAIN INTENSITY OF DEEP DEPRESSION BY 0000UTC OF TOMMORROW, THE 16TH DECEMBER AND WEAKEN GRADUALLY THEREAFTER. IT WOULD MOVE NEARLY WESTWARD TILL 1200UTC 16TH DECEMBER AND THEN RECURVE WEST-SOUTHWESTWARDS/SOUTHWESTWARDS.

BAY OF BENGAL:

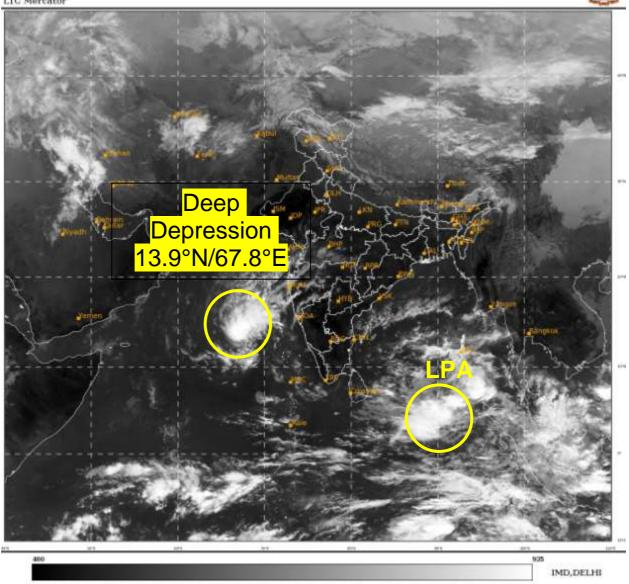
SEA SURFACE TEMPERATURE IS ABOUT 28-29°C OVER SOUTH BOB AND ADJOINING EQUATORIAL INDIAN OCEAN. LOW LEVEL RELATIVE VORTICITY IS AROUND 60X10⁻⁵ S⁻¹ OVER SOUTH ANDAMAN SEA AND ADJOINING EQUATORIAL INDIAN OCEAN. LOW LEVEL CONVERGENCE IS ABOUT 10-15X10⁻⁵ S⁻¹ OVER SOUTHEAST BOB AND ADJOINING AREAS. UPPER LEVEL DIVERGENCE IS ABOUT 15-20X10⁻⁵ S⁻¹ OVER SOUTHEAST BOB AND ADJOINING EQUTORIAL INDIAN OCEAN. MODERATE VERTICAL WIND SHEAR OF ABOUT 15-20 KNOTS IS PREVAILING AROUND SYSTEM AREA OVER SOUTHEAST BOB & ADJOINING AREAS. UPPER TROPOSPHERIC RIDGE IS SEEN NEAR 12.5N.

MOST OF THE MODELS ARE INDICATING EXISTING LOW PRESSURE AREA OVER SOUTHEAST BOB AND ADJOINING EAST INDIAN OCEAN TO MOVE WESTWARDS WITH SLIGHT INTENSIFICATION TILL 17TH MORNING AND WEAKEN THEREAFTER.

IN VIEW OF ABOVE, THE LOW PRESSURE AREA OVER SOUTHEAST BAY OF BENGAL & ADJOINING AREAS OF EAST EQUATORIAL INDIAN OCEAN IS LIKELY TO MOVE GRADUALLY WESTWARDS AND BECOME WELL MARKED LOW PRESSURE AREA OVER THE SAME REGION DUREING NEXT 12 HOURS. THEREAFTER, IT WOULD CONTINUE TO MOVE WESTWARDS AND MAINTAIN ITS INTENSITY OVER SOUTH BAY OF BENGAL TILL 0000UTC OF 17TH DECEMBER 2022.

ARULALAN T SCIENTIST-C RSMC NEW DELHI

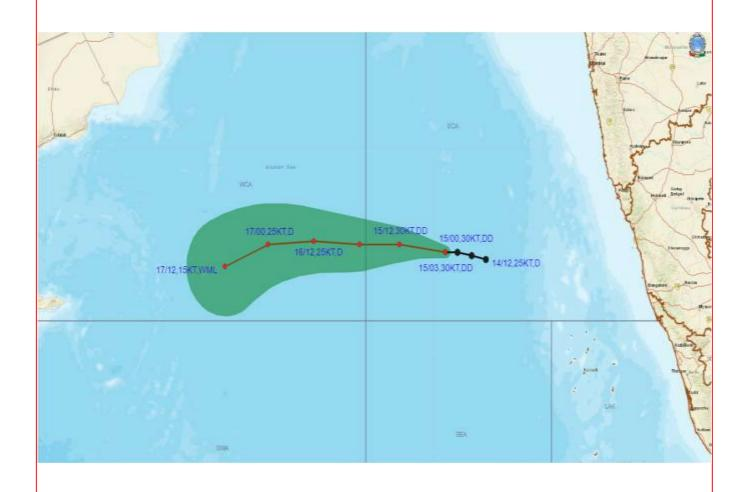




LPA - Low Pressure Area



OBSERVED AND FORECAST TRACK OF DEEP DEPRESSION OVER EASTCENTRAL ARABIAN SEA BASED ON 0300 UTC OF 15TH DECEMBER, 2022



DATE/TIME IN UTC IST=UTC + 0530

L: LOW PRESSURE AREA


WML: WELL MARKED LOW PRESSURE AREA

D: DEPRESSION (17-27 KT)

DD: DEEP DEPRESSION (28-33 KT) CS: CYCLONIC STORM (34.47 KT)
SCS: SEVERE CYCLONIC STORM (48.63KT)
VSCS: VERY SEVERE CYCLONIC STORM (64.89 KT)

ESCS: EXTREMELY SEVERE CYCLONIC STORM (90-119 KT)

SuCS: SUPER CYCLONIC STORM (≥ 120 KT)





OBSERVED AND FORECAST TRACK ALONGWITH QUADRANT WIND DISTRIBUTION OF DEEP DEPRESSION OVER EASTCENTRAL ARABIAN SEA BASED ON 0300 UTC OF 15TH DECEMBER. 2022

